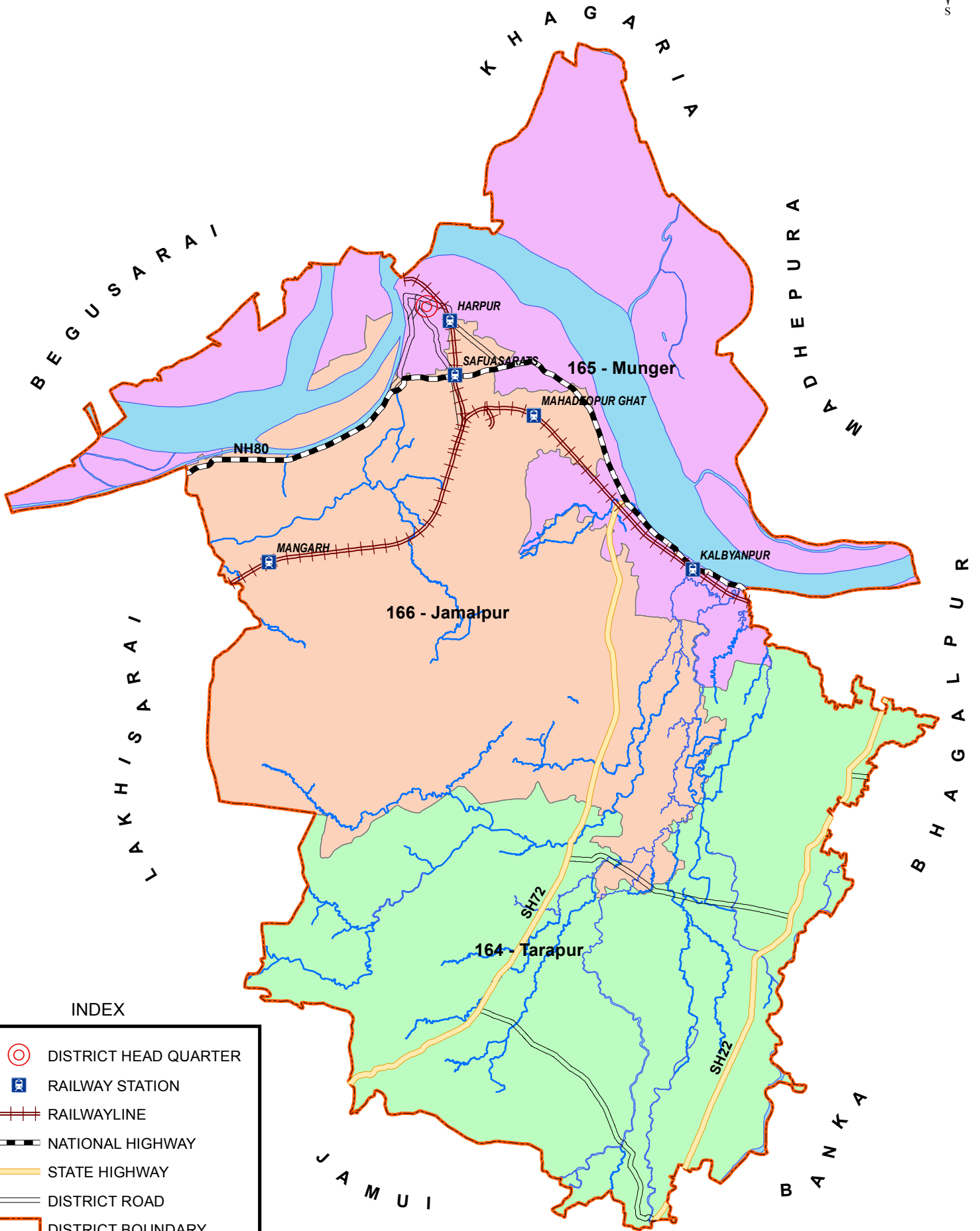










MAP OF MUNGER DISTRICT



INDEX

-  DISTRICT HEAD QUARTER
-  RAILWAY STATION
-  RAILWAYLINE
-  NATIONAL HIGHWAY
-  STATE HIGHWAY
-  DISTRICT ROAD
-  DISTRICT BOUNDARY
-  RIVER

PREPARED BY:-

